HR70-14

NPIC/R-5011/64

November 1964



PHOTOGRAPHIC INTERPRETATION REPORT

TCS-9081/64

Copy 108
6 Pages

APPROVED FOR RELEASE
- HISTORICAL COLLECTION
DIVISION-HR70-14 DATE:
05-31-2012

SOVIET MILITARY ORDER OF BATTLE KIYEV MD



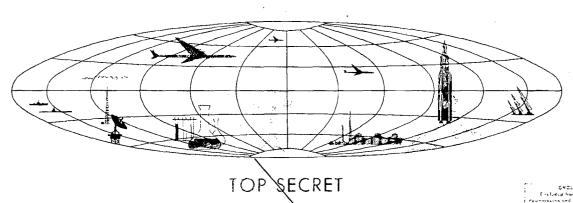


Handle Via TALENT - KEYHOLE Control Only

WARNING

This document contains classified information affecting the national security of the United States within the meaning of the espionage laws U. S. Code Title 18, Sections 793 and 794. The law prohibits its transmission or the revelation of its contents in any manner to an unauthorized person, as well as its use in any manner prejudicial to the safety or interest of the United States or for the benefit of any foreign government to the detriment of the United States. It is to be seen only by personnel especially indoctrinated and authorized to receive TALENT-KEYHOLE information. Its security must be maintained in accordance with KEYHOLE and TALENT regulations.

NATIONAL PHOTOGRAPHIC INTERPRETATION CENTER





TCS-9081/64 NPIC/R-5011/64

PREFACE

This report is one in a series on Soviet Ground Force and logistic installations being prepared for a DIA/CIA Panel. The series is being coordinated, published and disseminated by NPIC. The photographic analysis is being performed by the NPIC Photographic Analysis Group, the CIA Photographic Intelligence Division (NPIC), and the Production Center 1P1c (DIA). The photographic analysis for this particular report was performed by the NPIC Photographic Analysis Group.

In the interest of uniformity, the titles and letter designators for the facilities observed at these installations are identical with those appearing in the project requirement. When a specific facility is not observed both its title and letter designator are omitted in the report.

Titles and letter designators for the various facilities are as follows: (A) railroad service, (B) road service, (C) landing strips, (D) administrative and troop housing areas, (E) storage areas, (F) ammunition storage areas, (G) POL storage areas, (H) other buildings and facilities, (J) equipment storage/maintenance areas, (K) athletic fields, (L) small arms firing ranges, (M) driver training areas, (N) tank/assault gun firing ranges, (P) flat trajectory firing ranges, (Q) artillery emplacements (batteries), (R) infantry or combined arms field training area or courses, (S) special training facilities, (T) unidentified facilities or tracking activity.



TCS-9081/64 NPIC/R-5011/64

KIROVOGRAD ARMY BARRACKS KREMLIN

(48-30N 032-15E)

KIROVOGRAD, KIROVOGRADSKAYA OBLAST, USSR

KIYEV MD

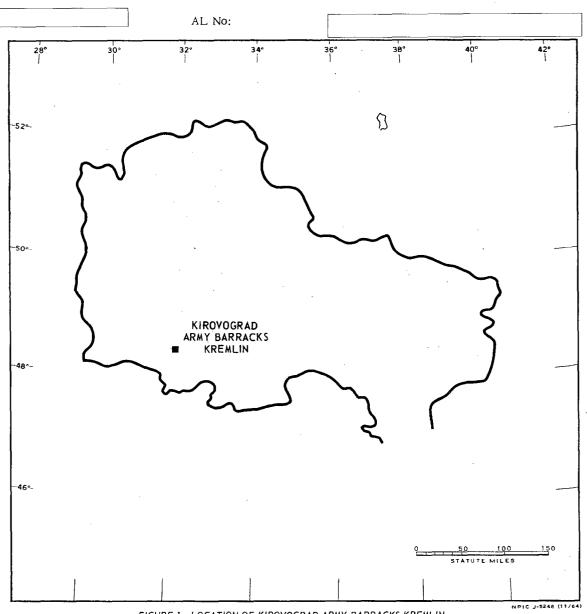


FIGURE 1. LOCATION OF KIROVOGRAD ARMY BARRACKS KREMLIN.

TOP SECRET RUFF

Handle Via TALENT-KEYHOLE Control System Only

TCS-9081/64 NPIC/R-5011/64



FIGURE 2. KIROVOGRAD ARMY BARRACKS KREMLIN, JUNE 1964.



TCS-9081/64 NPIC/R-5011/64

SUMMARY

Kirovograd Army Barracks Kremlin is located in the southwest section of Kirovograd, within the walls of an old fort (Figure 1).

The barracks area covers approximately 50 acres and includes an administration building, 3 barracks, 2 storage buildings, 7 support

buildings, and 2 possible vehicle storage/maintenance buildings (Figures 2 and 3).

The installation was covered by 9 KEYHOLE missions between December 1961 and September 1964. It appears active and no significant change in facilities was observed during this period.

DESCRIPTION OF INSTALLATION

Road Service

The installation is served by Kirovograd city streets.

Administrative and Troop Housing Area

Area D contains an administration building, 3 barracks, 2 storage buildings, and 5 support buildings.

Equipment Storage/Maintenance Area

Area J contains 2 possible vehicle storage/maintenance buildings, measuring 160 by 40 feet and 130 by 40 feet, and 2 support buildings.

· + -

TCS-9081/64 NPIC/R-5011/64

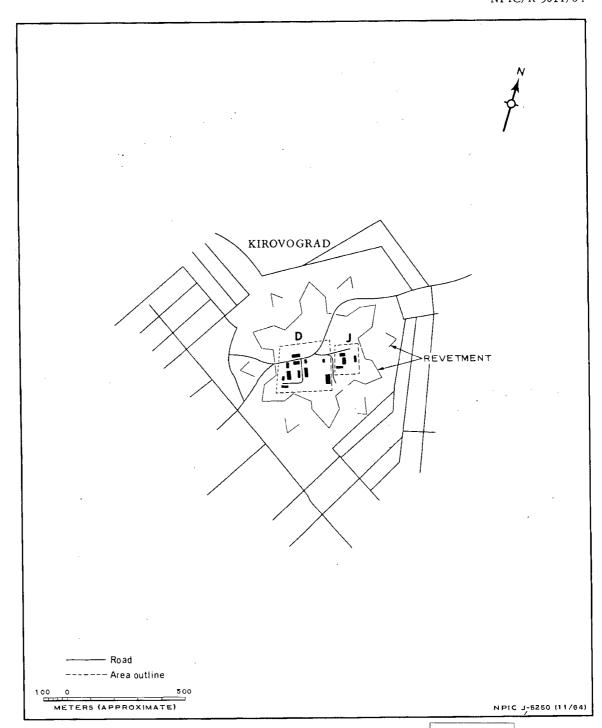


FIGURE 3. KIROVOGRAD ARMY BARRACKS KREMLIN. Sketch compiled from

February 1964.

TOP SECRET RUFF

Handle Via TALENT-KEYHOLE Control System Only

TOP SECRET RUFF

Handle Via TALENT-KEYHOLE Control System Only

N-799/64

TCS-9081/64 NPIC/R-5011/64

REFERENCES	
PHOTOGRAPHY	
•	
· ·	
•	
WARE OR CHAPTE	
MAPS OR CHARTS	
US Air Target Chart, Series 200, Sheet D233-25HL, 3d ed, Aug 62-(SECRET)	
DOCUMENTS	
REQUIREMENT	
C-RR4-81,614 (partial answer)	
· ·	
NPIC PROJECT	

TOP SECRET

TOP SECRET