HR70-14 NP1C/R-5135/64 December 1964

PHOTOGRAPHIC INTERPRETATION REPORT

CRET

TCS-10656/64 Copy _______ 6 Pages

SOVIET MILITARY ORDER OF BATTLE

BALTIC MD

APPROVED FOR RELEASE

Historical Collection Division

HR70-14 DATE: 04-27-2012

1






Handle Via MARRY & KEYHOLE Control Only

WARNING

This document contains classified information affecting the national security of the United States within the meaning of the espionage laws U. S. Code Title 18, Sections 793 and 794. The law prohibits its transmission or the revelation of its contents in any manner to an unauthorized person, as well as its use in any manner prejudicial to the safety or interest of the United States or for the benefit of any foreign government to the detriment of the United States. It is to be seen only by personnel especially indoctrinated and authorized to receive TALENT-KEYHOLE information. Its security must be maintained in accordance with KEYHOLE and TALENT regulations.



Handle Via TALENT-KEYHOLE Control System Only

.

TCS-10656/64 NPIC/R-5135/64

PREFACE

SECRET CHESS RUFF

This report is one in a series on Soviet Ground Force and Logistic installations being prepared for a DIA/CIA Panel. The series is being coordinated, published and disseminated by NPIC. The photographic analysis is being performed by the NPIC Photographic Analysis Group, the CIA Photographic Intelligence Division (NPIC), and the Production Center 1P1c (DIA). The photographic analysis for this particular report was performed by the Production Center 1P1c.

In the interest of uniformity, the titles and letter designators for the facilities observed at these installations are identical with those appearing in the project requirement. When a specific facility is not observed both its title and letter designator are omitted in the report.

Titles and letter designators for the various facilities are as follows: (A) railroad service, (B) road service, (C) landing strips, (D) administrative and troop housing areas, (E) storage areas, (F) ammunition storage areas, (G) POL storage areas, (H) other buildings and facilities, (J) equipment storage/maintenance areas, (K) athletic fields, (L) small arms firing ranges, (M) driver training areas, (N) tank/ assault gun firing ranges, (P) flat trajectory firing ranges, (Q) artillery emplacements (batteries), (R) infantry or combined arms field training areas or courses, (S) special training facilities, (T) unidentified facilities or tracking activity.

SECRET CHESS RUFF

TOP

TOP SECRET CHESS RUFF

Handle Via TALENT-KEYHOLE Control System Only

TCS-10656/64 NPIC/R-5135/64

KALININGRAD ARMY BARRACKS ROTHENSTEIN

(54-45N 020-33E)

KALININGRAD, LATVIYSKAYA OBLAST, USSR

BALTIC MD

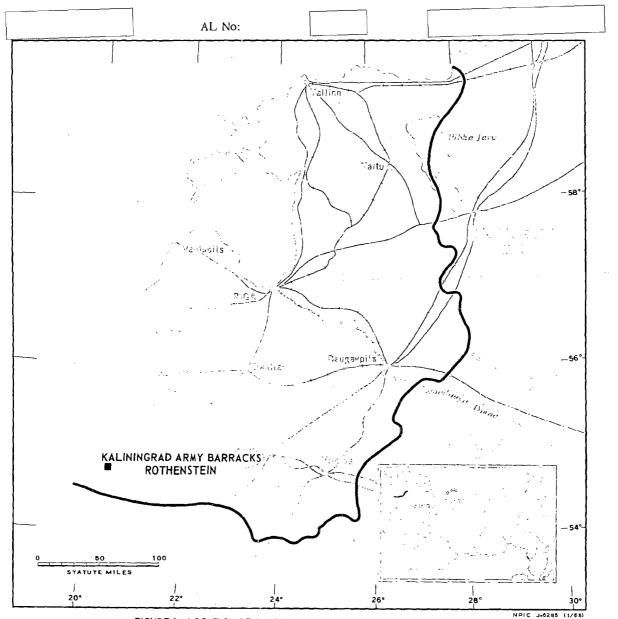


FIGURE 1. LOCATION OF KALININGRAD ARMY BARRACKS ROTHENSTEIN.


- 2 -

TOP SECRET CHESS RUFF

TOP SECRET CHESS RUFF

Handle Via TALENT-KEYHOLE Control System Only

TCS-10656/64 NPIC/R-5135/64



. . - 3 -

TOP SECRET CHESS RUFF

Handle Via TALENT-KEYHOLE Control System Only

TCS-10656/64 NPIC/R-5135/64

SUMMARY

SECRET CHESS RUFF

Kaliningrad Army Barracks Rothenstein is located in the northeast portion of Kaliningrad, approximately 1 kilometer (km) north of Kaliningrad Army Barracks Kummerav, and 3 km northwest of Kaliningrad/Devau Airfield (Figure 1).

The installation covers approximately 60 acres and contains 7 barracks, 3 probable administration buildings, 8 vehicle/equipment sheds, 2 vehicle maintenance buildings, 3 storage buildings, and 10 support buildings (Figures 2 and 3).

Six KEYHOLE missions of interpretable quality between August 1961 and June 1964 were used in the preparation of this report. Comparative analysis revealed no major changes to the installation during this period.

DESCRIPTION OF INSTALLATION

TOP SECRET CHESS RUFF

Railroad Service

Kaliningrad Railroad Station and Yards Rothenstein is located adjacent to the northwest portion of the area. Two rail spurs appear to serve the installation.

Road Service

Area is served by city streets of Kaliningrad.

Aircraft Landing Strips

Kaliningrad/Devau Airfield is 3 km southeast of the installation.

Administrative and Troop Housing Area

Area D contains 7 multistory barracks,

3 probable administration, 3 storage, and 7 support buildings.

Other Buildings and Facilities

Area H contains one long, narrow 500- by 15-foot building and 2 smaller, probably associated buildings.

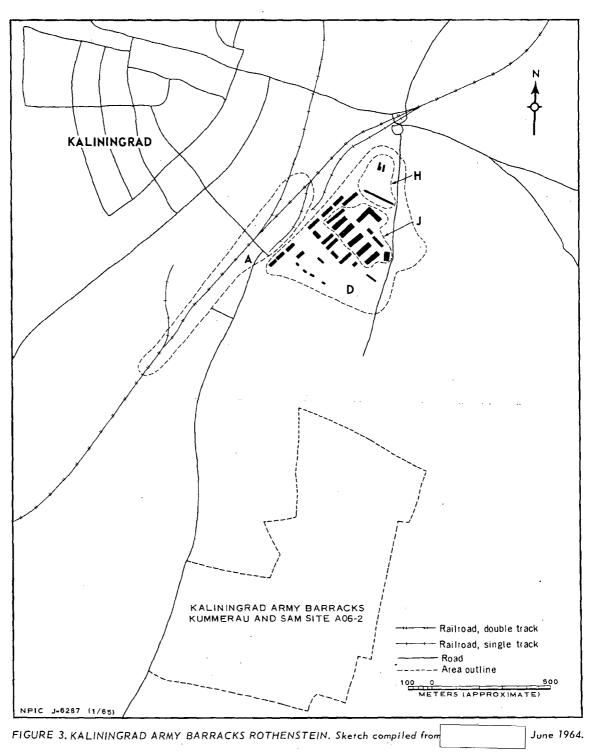
Equipment Storage/Maintenance Area

Eight vehicle/equipment sheds (one L-shaped 200 by 40 by 200 by 40 feet, one 300 by 50 feet, one 250 by 50 feet, and five 230 by 70 feet) and 2 vehicle maintenance buildings (one 150 by 80 feet, the other 200 by 40 feet) are located in Area J.

TOR SECRET CHESS RUFF

Handle Via TALENT-KEYHOLE Control System Only

TCS-10656/64 NPIC/R-5135/64



-5-

TOP SECRET CHESS RUFF

TOP SECRET CHESS RUFF

Handle Via TALENT-KEYHOLE Control System Only

TCS-10656/64 NPIC/R-5135/64

5

ŧ

REFERENCES

PHOTOGRAPHY_

MAPS OR CHARTS

US Air Target Chart, Series 200, Sheet 0169-10HL, 2d ed, Nov 63 (SECRET)

DOCUMENTS

REQUIREMENT

DIAAP-1-15-64 (partial answer)

NPIC PROJECT

11904/64

TOP SECRET CHESS RUFF

- 6 -

