

Handle Via TALENT-KEYHOLE Control System Only

TCS-10655/64 NPIC/R-5134/64

PREFACE

SECRET CHESS RUFF

This report is one in a series on Soviet Ground Force and Logistic installations being prepared for a DIA/CIA Panel. The series is being coordinated, published and disseminated by NPIC. The photographic analysis is being performed by the NPIC Photographic Analysis Group, the CIA Photographic Intelligence Division (NPIC), and the Production Center 1P1c (DIA). The photographic analysis for this particular report was performed by the Production Center 1P1c.

In the interest of uniformity, the titles and letter designators for the facilities observed at these installations are identical with those appearing in the project requirement. When a specific facility is not observed both its title and letter designator are omitted in the report.

Titles and letter designators for the various facilities are as follows: (A) railroad service, (B) road service, (C) landing strips, (D) administrative and troop housing areas, (E) storage areas, (F) ammunition storage areas, (G) POL storage areas, (H) other buildings and facilities, (J) equipment storage/maintenance areas, (K) athletic fields, (L) small arms firing ranges, (M) driver training areas, (N) tank/ assault gun firing ranges, (P) flat trajectory firing ranges, (Q) artillery emplacements (batteries), (R) infantry or combined arms field training areas or courses, (S) special training facilities, (T) unidentified facilities or tracking activity.

> Handle Via TALENT-KEYHOLE Control System Only

TOP SECRET CHESS RUFF

1

Handle Via TALENT-KEYHOLE Control System Only

TCS-10655/64 NPIC/R-5134/64

KALININGRAD ARMY BARRACKS BALLIT

(54-45N 020-30E)

KALININGRAD, LATVIYSKAYA OBLAST, USSR

BALTIC MD

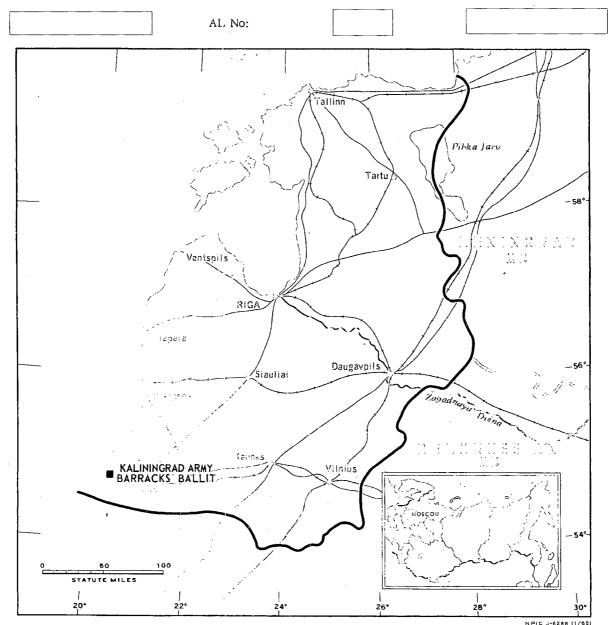



FIGURE 1. LOCATION OF ARMY BARRACKS BALLIT.

- 2 -

TOP SECRET CHESS RUFF

Handle Via TALENT-KEYHOLE Control System Only



Handle Via TALENT-KEYHOLE Control System Only

Handle Vio TALENT-KEYHOLE Control System Only

TOP SECRET CHESS RUFF

TCS-10655/64 NPIC/R-5134/64

SUMMARY

Kaliningrad Army Barracks Ballit is located on the northern outskirts of Kaliningrad, USSR (Figure 1). Associated with this barracks area is a training area which contains 4 small-arms ranges, a tank/assault-gun firing range, a flattrajectory firing range, a possible trackedvehicle driver-training course, and a small secured ammunition storage area.

The barracks and training area (Figures 2 and 3) covers approximately 500 acres. The barracks area contains 10 multistory barracks,

6 administration buildings, 3 vehicle storage/ maintenance buildings, 9 storage buildings, 9 support buildings, a figure-8 driver-training course, and an athletic field.

This installation was covered by 6 KEY-HOLE missions between August 1961 and June 1964. Comparative analysis reveals that during the summer months the activity is heavy, while winter coverage of the area reveals no significant activity.

DESCRIPTION OF INSTALLATION

- 4 -

ECRET CHESS RUFF

Road Service

Primary and secondary roads from Kaliningrad serve the installation.

Administrative and Troop Housing Area

Area D contains 10 multistory barracks, 6 administration buildings, 2 U-shaped vehicle storage/maintenance buildings (380 by 45 feet with 120- by 50-foot wings), an L-shaped vehicle storage/maintenance building (280 by 50 feet and 260 by 50 feet), 9 storage buildings, 9 support buildings, an athletic field and a figure-8 driver-training course.

Ammunition Storage Area

Area F contains 4 small buildings in asecured area.

Other Facilities

Area H contains an old fort. Ground scarring indicates usage for storage or other activity. Area L contains 4 small-arms firing ranges (330 by 40 feet) and a probable range support building.

Driver-Training Area

Small - Arms Firing Ranges

Area $\,M$ is a possible tracked-vehicle training course.

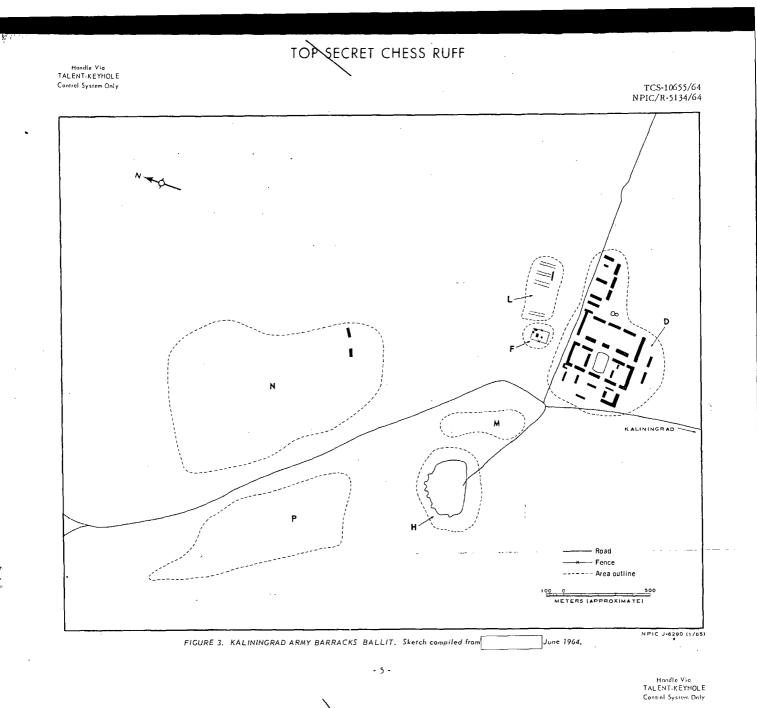
Tank/Assault-Gun Firing Range

Area N is a 3,500-foot range consisting of two 2,700-foot single-track lanes with turnaround areas and 5 targets, and one 1,600-foot single-track lane with a possible turnaround area and 2 targets. This lane is apparently not in use and the targets may be used by the other 2 firing lanes. Two probable range support buildings are at the rear of the 2 longer lanes.

Flat-Trajectory Firing Ranges

Area P contains a 2,800-foot flat-trajectory firing range, with numerous targets at various ranges,

Hondle Via TALENT-KEYHOLE Control System Only



Handle Via TALENT-KEYHOLE Control System Only

REFERENCES

TCS-10655/64 NPIC/R-5134/64

REFE

PHOTOGRAPHY

MAPS OR CHARTS

US Air Target Chart, Series 200, Sheet 0169-10HL, 3d cd, Nov 63 (SECRET)

DOCUMENTS

Army. PIB-TK-4-62, Military Basracks and Training Area, Kaliningrad, USSR, Mat 62 (TOP SECRET CHESS RUFF)

·-----

REQUIREMENT

DIAAP-1-15-64 (partial answer)

NPIC PROJECT

11904/64

- 6 -

TOP SECRET CHESS RUFF

Handle Via TALENT-KEYHOLE Control System Only

TOP SECRET

TOP SECRET