HR70-14

Copy 108
6 Pages

February 1965

PHOTOGRAPHIC INTERPRETATION REPORT


SOVIET MILITARY ORDER OF BATTLE BALTIC MD

APPROVED FOR RELEASE
Historical Collection Division

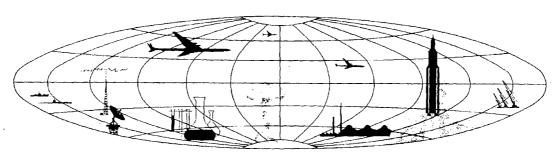
HR70-14 DATE: 04-27-2012







NATIONAL PHOTOGRAPHIC INTERPRETATION CENTER



TOP SECRET

Caption of the contract of the



PREFACE

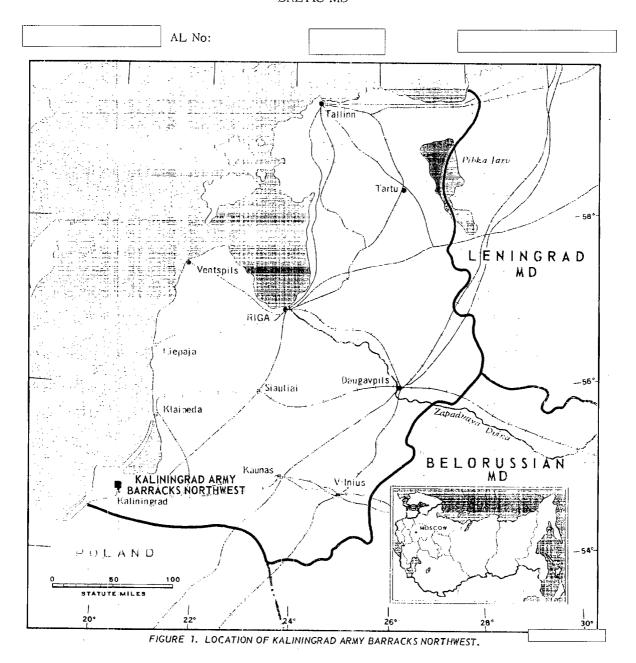
This report is one in a series on Soviet Ground Force and Logistic installations being prepared for a DIA/CIA Panel. The series is being coordinated, published and disseminated by NPIC. The photographic analysis is being performed by the NPIC Photographic Analysis Group, the CIA Photographic Intelligence Division (NPIC), and the Production Center 1P1a (DIA). The photographic analysis for this particular report was performed by the Production Center 1P1a.

In the interest of uniformity, the titles and letter designators for the facilities observed at these installations are identical with those appearing in the project requirement. When a specific facility is not observed both its title and letter designator are omitted in the report.

Titles and letter designators for the various facilities are as follows: (A) railroad service, (B) road service, (C) landing strips, (D) administrative and troop housing areas, (E) storage areas, (F) ammunition storage areas, (G) POL storage areas, (H) other buildings and facilities, (J) equipment storage/maintenance areas, (K) athletic fields, (L) small arms firing ranges, (M) driver training areas, (N) tank/assault gun firing ranges, (P) flat trajectory firing ranges, (Q) artillery emplacements (batteries), (R) infantry or combined arms field training areas or courses, (S) special training facilities, (T) unidentified facilities or tracking activity.

KALININGRAD ARMY BARRACKS NORTHWEST (54-44N 020-28E)

KALININGRAD, LATVIYSKAYA SSR, USSR BALTIC MD



- 2 -



FIGURE 2. KALININGRAD ARMY BARRACKS NORTHWEST, KALININGRAD, USSR, JUNE 1964.

SUMMARY

Kaliningrad Army Barracks Northwest is located on the northwest edge of Kaliningrad (Figure 1), 5 kilometers (km) southeast of Kaliningrad/Proveren Airfield and 1 km south of Kaliningrad Army Barracks Sharlottenburg.

The installation covers approximately 50 acres and contains 4 multistory barracks, 4 administration buildings, 6 vehicle storage/

maintenance buildings, 4 storage buildings, 4 support buildings and an athletic field (Figures 2 and 3).

Eight KEYHOLE missions of interpretable quality covered the area from August 1961 to September 1964. Comparative analysis reveals no major changes.

DESCRIPTION OF INSTALLATION

Railroad Service

Rail service is available in Kaliningrad.

Road Service

The area is served by city streets.

Aircraft Landing Strip

Kaliningrad/Proveren Airfield
is located 5 km northwest of the installation.

Administrative and Troop Housing Area

Area D contains 4 multistory barracks and 3 administration buildings.

Equipment Storage/Maintenance Area

Area J contains one 450- by 90-foot vehicle maintenance/storage building, one 150- by 90-foot vehicle maintenance building, one 200- by 90-foot vehicle/equipment storage shed, 3 vehicle storage buildings, 380 by 45 feet, 280 by 70 feet, and 230 by 70 feet, 1 administration building, 2 equipment storage buildings, 2 storage sheds, and 4 support buildings.

Athletic Field

Area K is an athletic field.

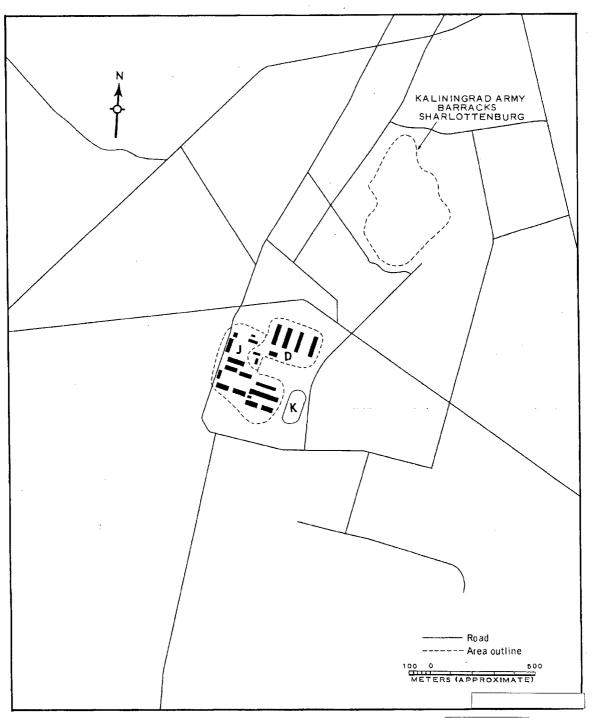


FIGURE 3. KALININGRAD ARMY BARRACKS NORTHWEST. Sketch compiled from June 1964.

- 5 -

	TOT SECRET	JIESS KOIT	
	REFERENCES		
		F. A. C. S. A. C.	
		(31,40,13,-2,-4,-0,-2,-2,-)	
MAPS OR CHARTS US Air Targot Chart	, Series 200, Sheet 0169-10HL, 3d ed, No	ov 63 (SECRET)	
DOCUMENTS			
REQUIREMENT			
DIAΛP-1-15-64 (part	cial answer)		
NPIC PROJECT			
11904/64			

TOP SECRET

TOP SECRET