

SECRET RUFF

TCS-80-2076+

PREFACE

This report is one in a series on Soviet Ground Force and Logistic installations being prepared for a DIA/CIA Panel. The series is being coordinated, published and disseminated by NPIC. The photographic analysis is being performed by the NPIC Photographic Analysis Group, the CIA Photographic Intelligence Division (NPIC), and the Production Center IP1a (DIA). The photographic analysis for this particular report was performed by the Production Center IP1a.

In the interest of uniformity, the titles and letter designators to the facilities observed at these installations are identical with those appearing in the project requirement. When a specific facility is not observed both its title and letter designator are omitted in the report.

Titles and letter designators for the various facilities are as follows: (A) railroad service, (B) road service, (C) landing strips, (D) administrative and troop housing areas, (E) storage areas, (F) aumunition storage areas, (G) POL storage areas, (H) other buildings and facilities, (J) equipment storage/maintenance areas, (K) athletic fields, (L) small arms firing ranges, (M) driver training areas, (N) tank/ assault gun firing ranges, (P) flat trajectory firing ranges, (Q) artillety emplacements (batteries), (R) infantry or combined arms field training areas or courses, (S) special training facilities, (T) unidentified facilities or tracking activity.



. 1 -

Third o State TAU (1945-K1, (HOL)) Contral System Only

TOP SECRET RUFF

TCS-80150/65

STORAGE AREA

(58-21N 022-05E)

KIHELKONNA, SAAREMAA ISLAND, ESTONSKAYA SSR, USSR

BALTIC MD

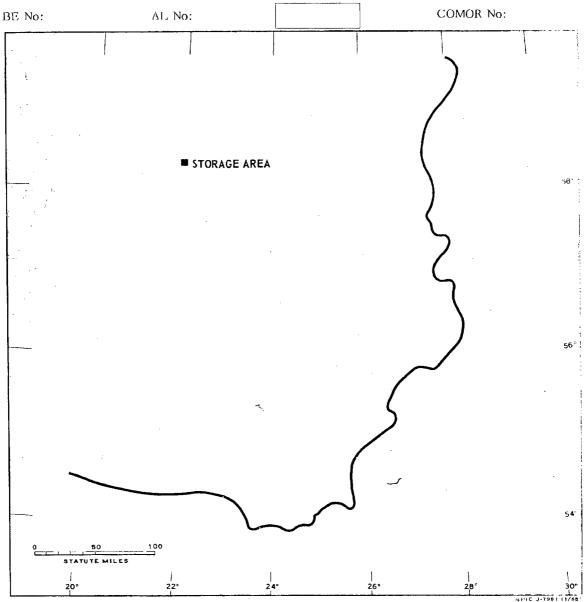


FIGURE 1. LOCATION OF STORAGE AREA, KIHELKONNA, SAAREMAA ISLAND, USSR.

- 2 -



Hundle Via FALENT-KEYHOLE Control System Only





TOP SECRET RUFF

FIGURE 2. STORAGE AREA, KIHELKONNA, SAAREMAA ISLAND, USSR, JUNE 1964



Handle Via TALENT-KEYHCILE Control System Only

.....

18 (1 mm

TCS-80150/65

SUMMARY

CRET RUFF

A storage area (Figure 1) is located 2.5 kilometers (km) southeast of Kihelkonna, 6 km east southeast of the Kihelkonna Seaplane Station and 12 km west-northwest of the Monnuste Airfield (BE ______ The installation covers approximately 120 acres and contains administration buildings and storage buildings (Figures 2 and 3).

A comparison of KEYHOLE photography of July 1963 and June 1964 reveals no significant changes.

DESCRIPTION OF INSTALLATION

Railroad Service

Two single-track rail lines are adjacent to the installation.

Administration and Troop Housing Areas


Area D1 contains 2 administration buildings. -Area D2 contains 4 barracks.

General Storage Area

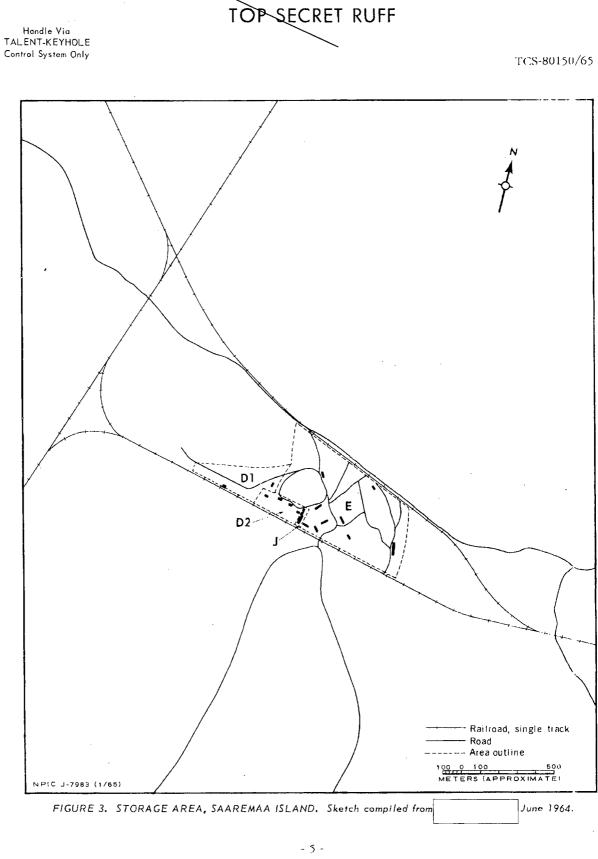
Area E contains 9 storage buildings.

Equipment Storage/Maintenance Area

Area J contains 1 irregular vehicle storage building approximately 165 by 40 feet and 110 by 20 feet.



Handle Vio TALENT-KEYHOLE Control System Only



TOP SECRET RUFF

Handle Via TALENT-KEYHOLE Control System Only



REFERENCES

ECRET RUFF

PHOTOGRAPHY

MAPS OR CHARTS

US Air Target Chart, Series 200, Sheet 0152-15, 3d ed, Jan 63 (SECRET)

US Air Target Chart, Series 200, Sheet 0152-11, 3d ed, Dec 62 (SECRET)

DOCUMENT

Army. PIB/TK/25/64, Storage Area, Ballie MD, Kihelkonna, USSR, Feb 64 (TOP SECRET RUFF)

REQUIREMENT

DIAAP-1-15-64 (partial answer)

NPIC PROJECT

11904/64



- 6 -

Handle Via TALENT-KEYHOLE Control System Caly

TOP SECRET

5 · · · Same and the second . .

TOP SECRET

21 *24*€¹

-