HR70-14

TOP SECRET

Copy **108** 6 Pages



March 1965

SOVIET MILITARY ORDER OF BATTLE BALTIC MD

APPROVED FOR RELEASE

Historical Collection Division

HR70-14

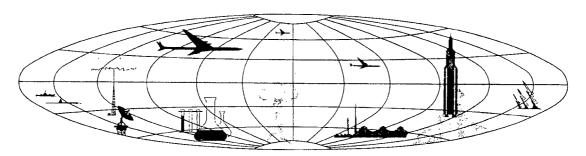
DATE: 04-27-2012







NATIONAL PHOTOGRAPHIC INTERPRETATION CENTER



TOP SECRET

GMOUP | Sechided from automatur Comprading and declassification

PREFACE

This report is one in a series on Soviet Ground Force and Logistic installations being prepared for a DIA/CIA Panel. The series is being coordinated, published and disseminated by NPIC. The photographic analysis is being performed by the NPIC Photographic Analysis Group, the CIA Photographic Intelligence Division (NPIC), and the Production Center 1P1a (DIA). The photographic analysis for this particular report was performed by the Production Center 1P1a.

In the interest of uniformity, the titles and letter designators for the facilities observed at these installations are identical with those appearing in the project requirement. When a specific facility is not observed both its title and letter designator are omitted in the report.

Titles and letter designators for the various facilities are as follows: (A) railroad service, (B) road service, (C) landing strips, (D) administrative and troop housing areas, (E) storage areas, (F) ammunition storage areas, (G) POL storage areas, (H) other buildings and facilities, (J) equipment storage/maintenance areas, (K) athletic fields, (L) small arms firing ranges, (M) driver training areas, (N) tank/assault gun firing ranges, (P) flat trajectory firing ranges, (Q) artillery emplacements (batteries), (R) infantry or combined arms field training areas or courses, (S) special training facilities, (T) unidentified facilities or tracking activity.

JELGAVA ARMY BARRACKS (56-39N 023-42E) JELGAVA, LATVIYSKAYA SSR, USSR

BALTIC MD

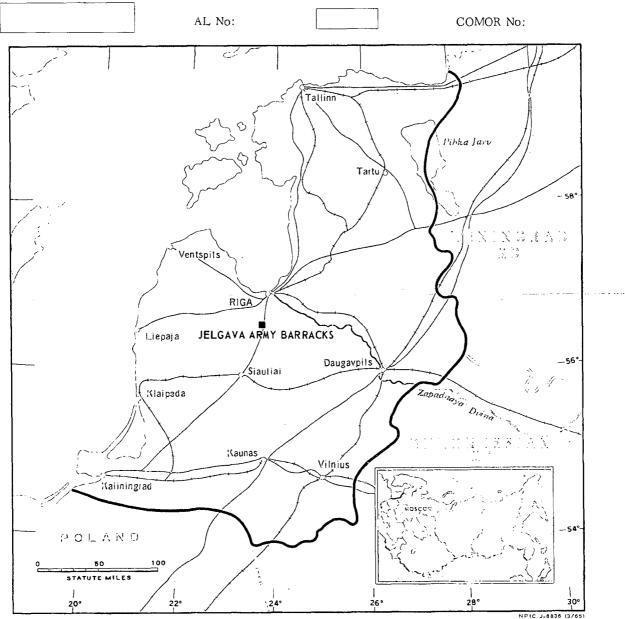


FIGURE 1. LOCATION OF JELGAVA ARMY BARRACKS.




FIGURE 2. JELGAVA ARMY BARRACKS, JELGAVA, USSR, JULY 1963.

NPIC J-8837 (3/65

· 3 **-**

SUMMARY

Jelgava Army Barracks is located 1 kilometer (km) west of Jelgava and 2 km south of Jelgava Airfield (Figure 1).

The installation is fenced, covers 40 acres, and contains 11 barracks/administration buildings, 5 storage/support buildings, 1 vehicle maintenance/storage building, 2 vehicle sheds,

2 support buildings, and 1 athletic field (Figures 2 and 3).

One TALENT and 6 KEYHOLE missions covered this area from July 1956 to November 1964. Comparative analysis reveals no significant change. The level of usage has remained constant.

DESCRIPTION OF INSTALLATION

Road Service

The installation is served by city streets.

Aircraft Landing Strip

Jelgava Airfield is 2 km north.

Administration and Troop Housing Area

Area D contains 11 multistory barracks/administration buildings and 5 storage/support buildings.

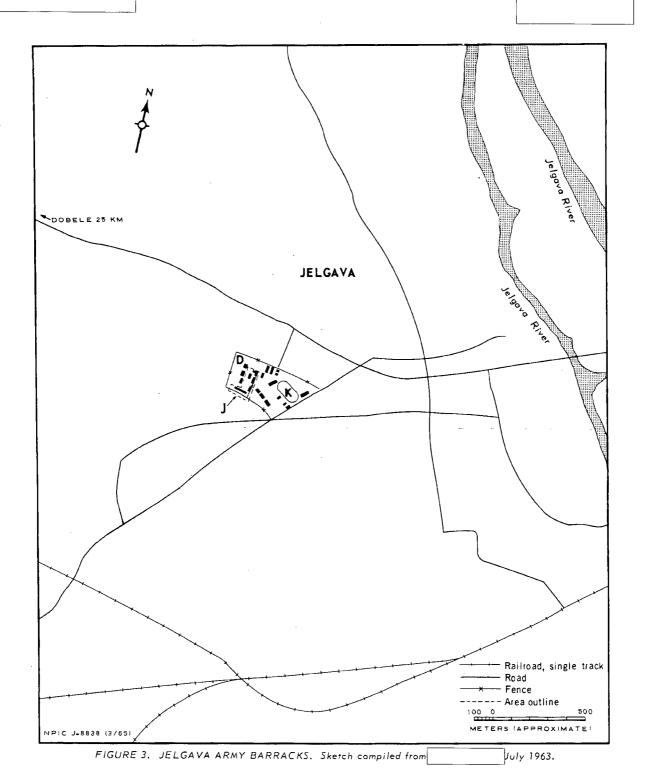
Equipment Storage/Maintenance Area

Area J contains one 120- by 40-foot vehicle maintenance/storage building, two 200- by 40-foot vehicle sheds, and 2 support buildings.

Athletic Field

Area K is an athletic field.

TOP SECRET CHESS RUFF



- 5 -

TOP SECRET CHESS RUFF

REFERENCES			
			:
	- C		
_	ECRET)		
, 2d ed, Feb bs (SECKET)		•	
elgava, USSR, Dec 62 (TOP S	SECRET CHESS RUFF)		
		•	
		•	
	•		
·			
	3-3-25MA, 1st ed, Aug 58 (Si, 2d ed, Feb 63 (SECRET)	3-2-25MA, 1st ed, Aug 58 (SECRET) , 2d ed, Feb 63 (SECRET) elgava, USSR, Dec 62 (TOP SECRET CHESS RUFF)	3-2-25MA, 1st ed, Aug 58 (SECRET) , 2d ed, Feb 63 (SECRET) stgava, USSR, Dec 62 (TOP SECRET CHESS RUFF)

TOP SECRET

TOP SECRET