

TCS-80668765 June 1965

PHOTOGRAPHIC INTERPRETATION REPORT

SOVIET MILITARY ORDER OF BATTLE MOSCOW MD

APPROVED FOR RELEASE HISTORICAL COLLECTION DIVISION HR70-14 DATE: 07-18-2012



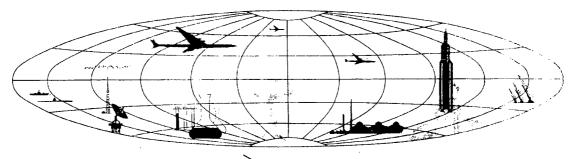


Handle Via TALENT - KEYHOLE Control Only

WARNING

This document contains classified information affecting the national security of the United States within the meaning of the espionage laws U. S. Code Title 18, Sections 793 and 794. The law prohibits its transmission or the revelation of its contents in any manner to an unauthorized person, as well as its use in any manner prejudicial to the safety or interest of the United States or for the benefit of any foreign government to the detriment of the United States. It is to be seen only by personnel especially indoctrinated and authorized to receive TALENT-KEYHOLE information. Its security must be maintained in accordance with KEYHOLE and TALENT regulations.

NATIONAL PHOTOGRAPHIC INTERPRETATION CENTER



TCS-80668/65

PREFACE

This report is one in a series on Soviet Ground Force and Logistic installations being prepared for a DIA/CIA Panel. The series is being coordinated, published and disseminated by NPIC. The photographic analysis is being performed by the NPIC Photographic Analysis Group, the CIA Photographic Intelligence Division (NPIC), and the Production Center 1P1a (DIA). The photographic analysis for this particular report was performed by the NPIC Photographic Analysis Group.

In the interest of uniformity, the titles and letter designators for the facilities observed at these installations are identical with those appearing in the project requirement. When a specific facility is not observed both its title and letter designator are omitted in the report.

Titles and letter designators for the various facilities are as follows: (A) railroad service, (B) road service, (C) landing strips, (D) administrative and troop housing areas, (E) storage areas, (F) ammunition storage areas, (G) POL storage areas, (H) other buildings and facilities, (J) equipment storage/maintenance areas, (K) athletic fields, (L) small arms firing ranges, (M) driver training areas, (N) tank/assault gun firing ranges, (P) flat trajectory firing ranges, (Q) artillery emplacements (batteries), (R) infantry or combined arms field training area or courses, (S) special training facilities, (T) unidentified facilities or tracking activity.

TOP SECRET CHESS RUFF

TCS-80668/65

KALININ ARMY BARRACKS NORTHWEST (56-52N 035-52E) KALININ, KALININSKAYA OBLAST, USSR MOSCOW MD

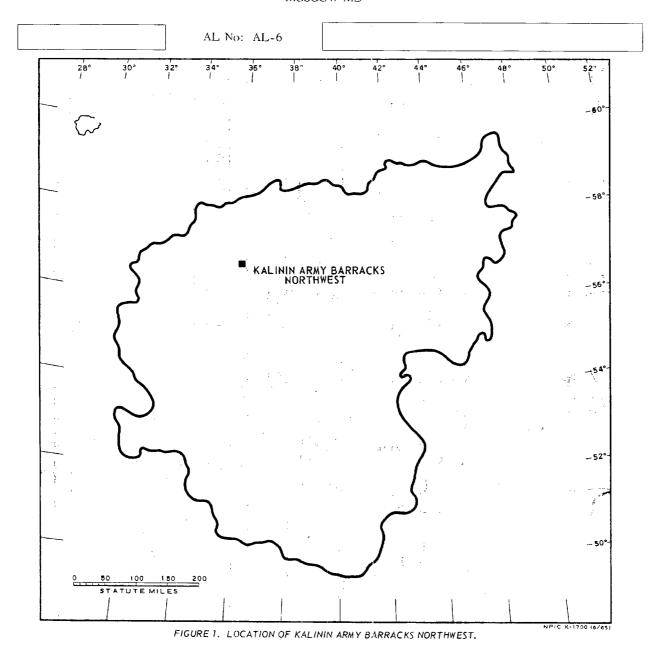








FIGURE 2. KALININ ARMY BARRACKS NORTHWEST, KALININ, USSR, JUNE 1964.



TCS-80668/65

SUMMARY

The Kalinin Army Barracks Northwest is located in the northwestern part of Kalinin, north of the Volga River (Figure 1).

This installation covers approximately 41 acres and contains 3 administration buildings, 6 barracks, 10 storage buildings, 12 support buildings, 4 vehicle maintenance buildings, and

3 probable vehicle sheds (Figures 2 and 3).

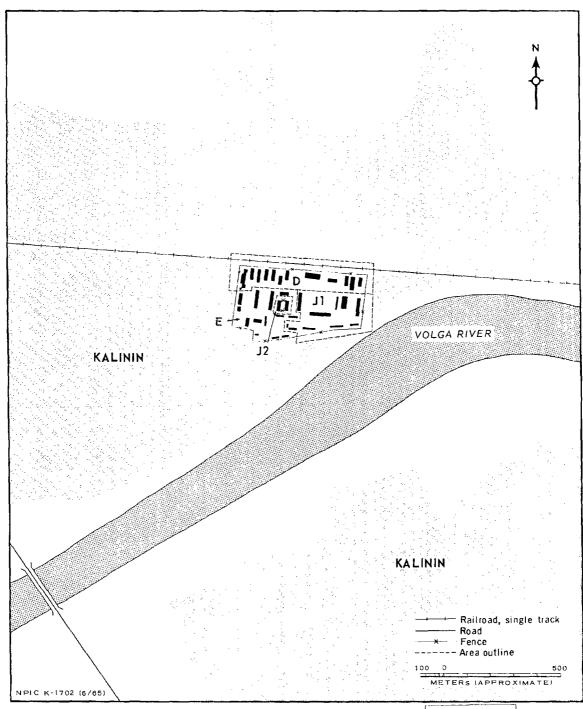
The installation is covered on TALENT photography of July 1956 and on 10 KEYHOLE missions between April 1962 and November 1964. Comparative analysis reveals no signifi-

cant change in facilities and a high level of activity during this period.

DESCRIPTION OF INSTALLATION

Road Service	large, 2 medium, and 9 small POL storage tanks.
The installation is served by city streets.	Kalinin Petroleum Storage Volga Southeast
	at 56-47-42N 036-00-25E
Administration and Troop Housing Area	contains 44 large, 11 medium, and 10 small POL
	storage tanks.
Area D contains 3 administration buildings,	
6 barracks, 2 storage buildings, and 2 support	Equipment Storage/Maintenance Areas
buildings.	Area J1 contains 2 vehicle maintenance
General Storage Area	buildings (285 by 50 feet and 250 by 50 feet), 3
Area E-contains-5-storage buildings-and-8	probable vehicle sheds (250 by 40 feet, 150 by 35
ζ, ζ,	feet, and 170 by 30 feet), 3 storage buildings, and
support buildings.	2 support buildings. Two rows of vehicles are
	visible in this area on June 1964 photography.
POL Storage Areas	Area J2 contains 2 vehicle maintenance
Kalinin Petroleum Storage No 2	buildings (each 150 by 45 feet).
at 56-51-12N 035-57-42E contains 2	

TCS-80668765



TOP SECRET CHESS RUFF

TCS-80668/65

REFERENCES

PHOTOGRAPHY				
		. 1984 6		
MAPS OR CHARTS US Air Target Chart, Series 200, Sheet 0	154-17HL, 2d ed, Jan	64 (SECRET)		
DOCUMENT Army. Intelligence Research Project P1	l-1301, Installation Lie	st, Soviet Ground Force	s, U88R, 1 Jul 60 (SECRET	·)
REQUIREMENT				
C-RR4-81,733 (partial answer)				
NPIC PROJECT				
11709/64				

TOP SECRET

TOP SECRET